

Land Use and Zoning Map Updates

The proposed changes included in this document result from a comprehensive effort to study the City's existing land use policies and zoning maps and suggest changes to accommodate future growth within the City.

This exhaustive effort has included feedback from citizens through a series of stakeholder meetings and neighborhood meetings held throughout the City.

The majority of zoning changes in the maps that follow represent "up zoning," allowing for more uses as a permitted land use or approval through the conditional use review process.


These recommended changes are largely the result of changes in roadway classifications (two lane to four or five-lane corridors) and general changes in land use of a specific area.

Work accomplished to date

Meetings:

- Stakeholders
 - City Council Members
 - Planning and Zoning Commissioners
 - Historic Preservation Commissioners
 - Residents and the general public
 - Engineers and design professionals
 - Realtors and brokers
 - Contractors
 - Business leaders
- Neighborhood Meetings Across the City
 - MLK Center Tuesday, March 12, 2019
 - Prien Lake Park Wednesday, March 13, 2019
 - Oak Park Middle School Thursday, March 14, 2019

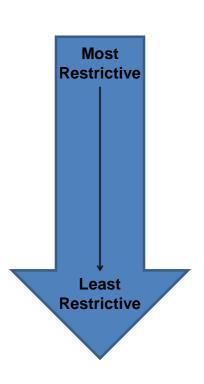


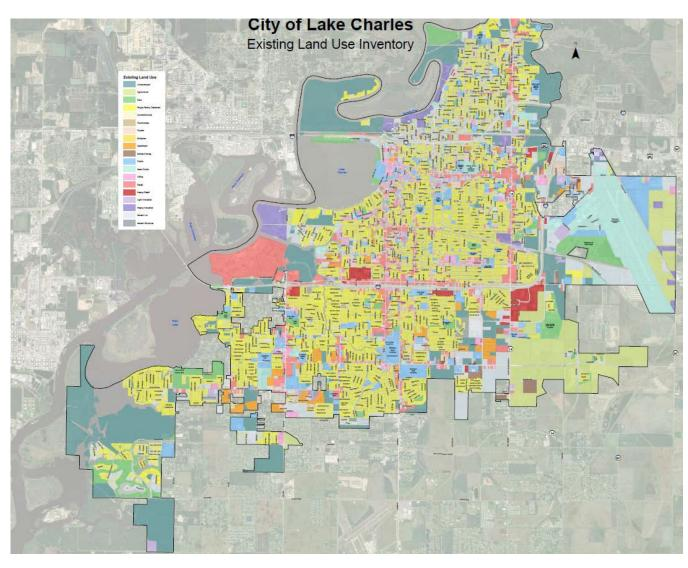


Zoning Classifications

Most Restrictive to Least Restrictive

- Residential
- Neighborhood
- Mixed Use
- Business
- Light Manufacturing
- Industrial





Permitted Uses by Type

Residential Zoning District:

- Single-family detached dwellings, provided it does not exceed seven dwelling units per acre
- Accessory uses
- Home occupations
- Public Uses (Schools, Libraries, etc.)
- Agriculture
- Accessory uses to the residential use

Permitted Uses by Type

Neighborhood Zoning District:

- Single-family attached and detached dwellings, provided it does not exceed 10 dwelling units per acre.
- Accessory uses
- Home occupations
- Public uses (schools, libraries, etc.)
- Churches
- Agriculture

Any non-residential use requires a Major Conditional Use Review Process

Permitted Uses by Type

Mixed Use Zoning District:

- Single-family attached and detached dwellings, provided it does not exceed 12 dwelling units per acre
- Accessory uses
- Home occupations
- Public uses (schools, libraries, etc.)
- Churches
- Agriculture
- Home Businesses
- Bed and Breakfast Facilities

Any non-residential use requires a Major or Minor Conditional Use Review Process

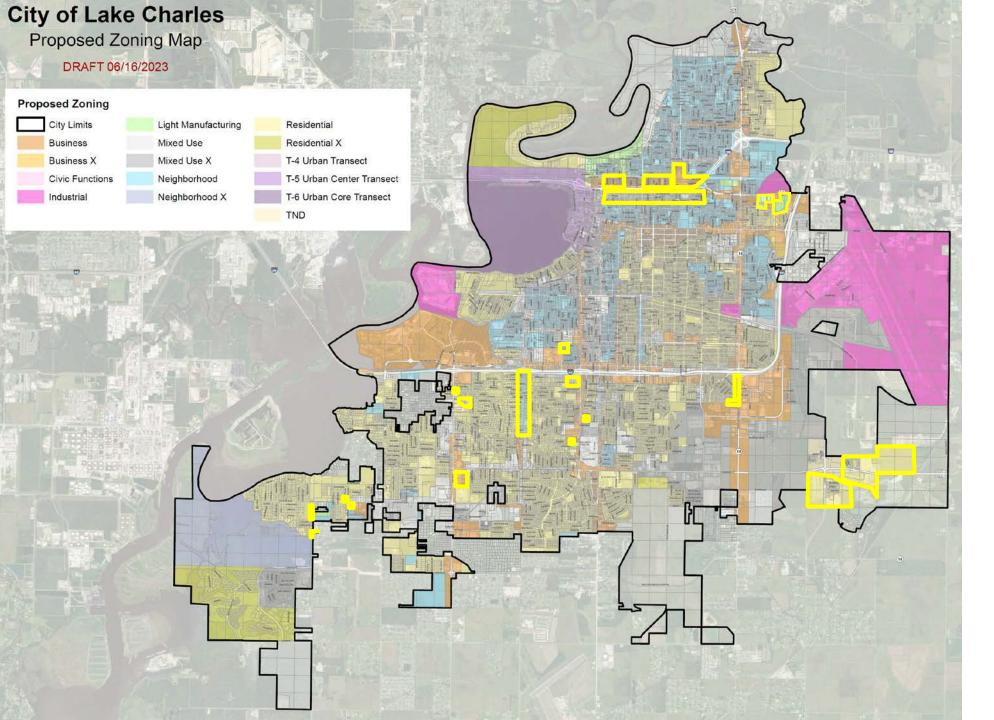
Permitted Uses by Type Business Zoning District:

- Indoor general retail and service establishments
- Offices and financial institutions
- Restaurants and entertainment
- Institutional uses
- Hotels and motels
- Public uses (schools, libraries, etc.)
- Kennels
- Recreational facilities
- Churches
- Agriculture
- Day care centers, provided the facility is fenced or enclosed so that children cannot leave the premises without adult supervision and the premises is buffered in accordance with <u>Section 24-5-209</u>
- Drive-in or drive-through facilities for the sale of food or beverages, provided that:
 - -The facility is installed on a permanent foundation
 - -The facility and use does not involve more than 2,500 square feet of total gross floor area
 - -The parcel of land on which the use is located fronts on a collector or arterial street
 - -The use is buffered in accordance with Section 24-5-209; and
 - -Parking and stacking for vehicles are provided in accordance with Section 24-5-208
- Outdoor retail sales and service establishments when the facility is buffered and landscaped in accordance with Sections 24-5-209 and 24-5-210, and the floor area ratio does not exceed 0.5, excluding tow yards or wrecker companies and storage of vehicles related thereto
- · Bed and Breakfast facilities

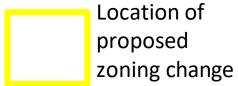
All other uses not listed above requires a Conditional Use review and approval

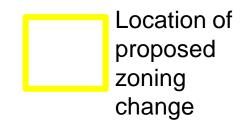
Permitted Uses by Type Light Manufacturing Zoning District:

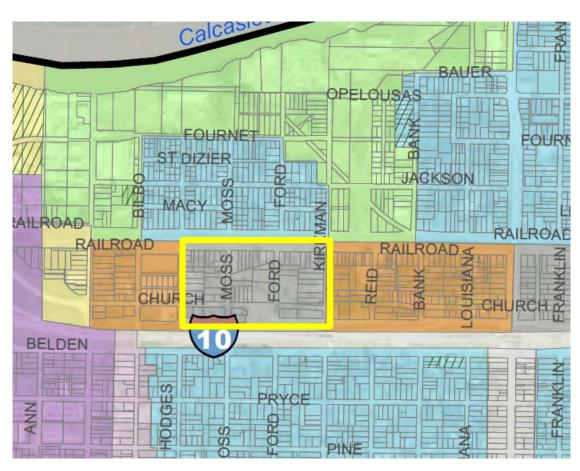
- Indoor/outdoor retail and service establishments
- Indoor woodworking, including cabinetmakers and furniture manufacturing
- Welding shops
- Restaurants and entertainment
- Agriculture
- Repair of scientific or professional instruments
- Building, heating, plumbing, or electrical warehousing
- Printing, publishing, and lithography
- Exterminators; janitorial and building maintenance warehouses
- Coatings, clothing or textile manufacturing
- Financial institutions and offices
- Public uses (schools, libraries, etc.)
- Structured parking facility, public or commercial
- Towers; provided that the use conforms to <u>Section 24-5-212</u>
- Multimodal, warehousing and distribution operations
- Transit station or terminal
- Artisan/craft product manufacturing
- Hotels and motels
- Recreational facilities
- Drive-in or drive-through facilities for the sale of food or beverages
- Accessory uses, including permanent storage vessels



Preliminary Overview of Additional Proposed Zone Change Locations (NEW)

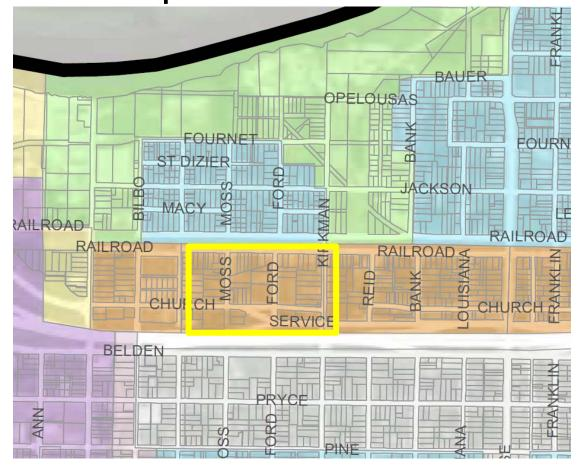




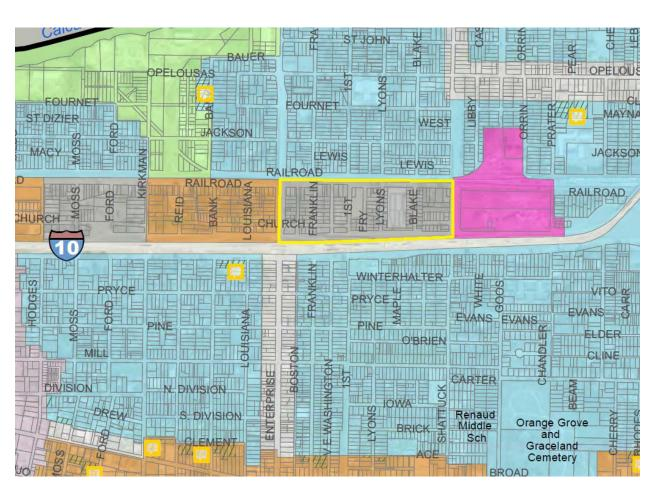


Current - Mixed Use

Proposed - Business

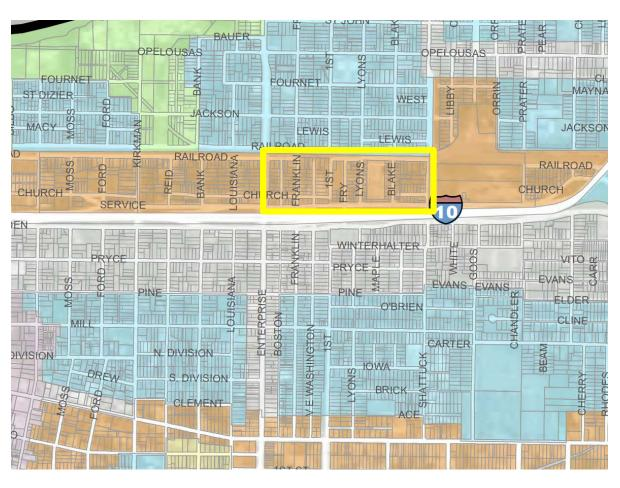




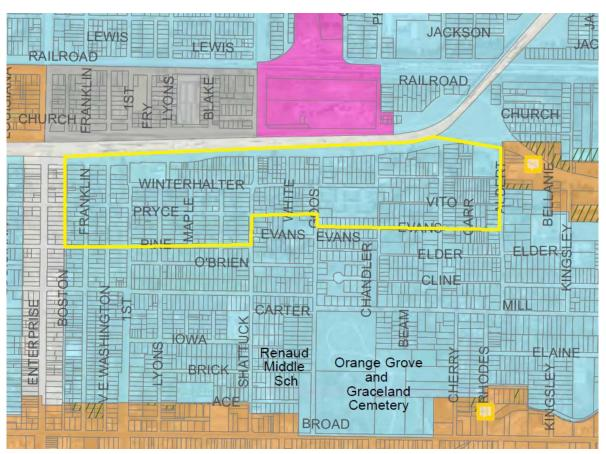


Current – Mixed Use

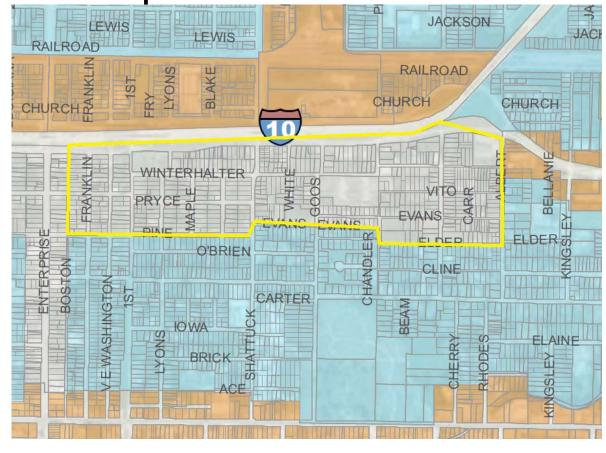
Proposed – Business





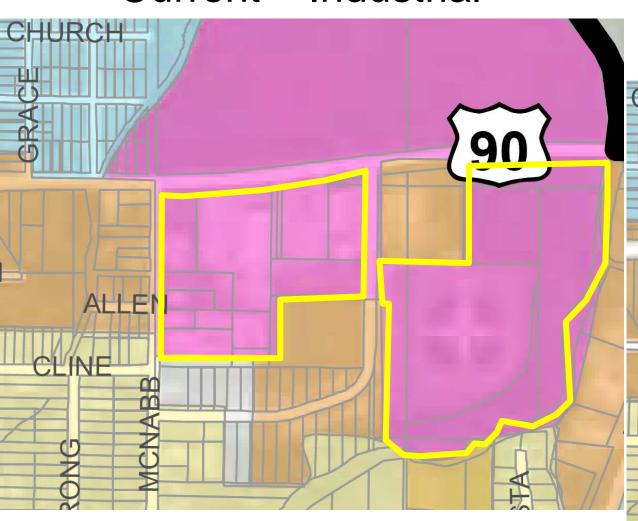


Current – Neighborhood

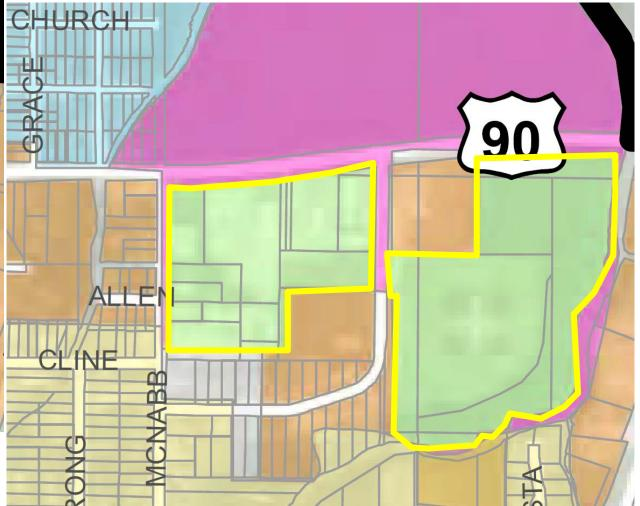




Current - Industrial

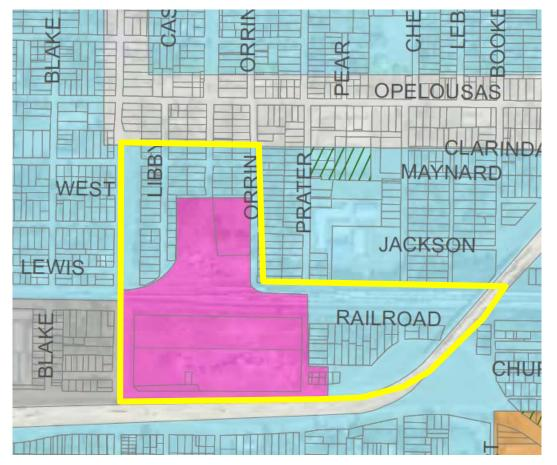


Proposed – Light Manufacturing



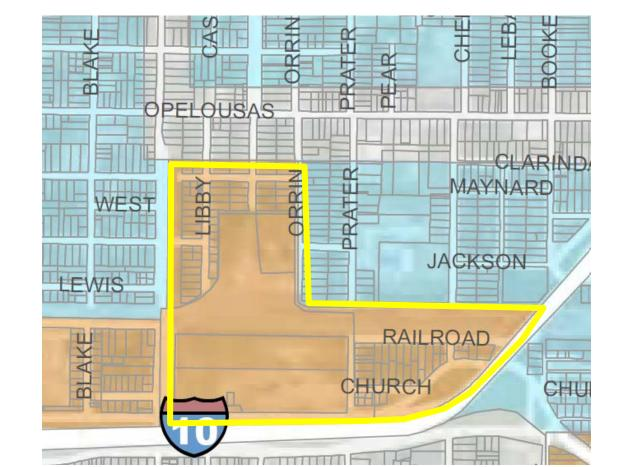
Districts A &





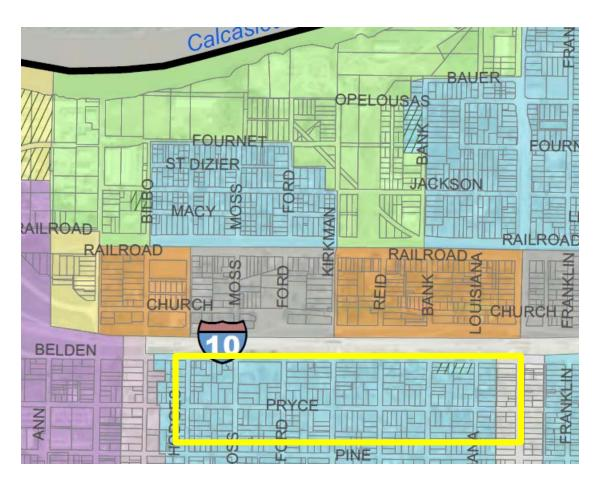
Current – Industrial and Neighborhood

Proposed – Business

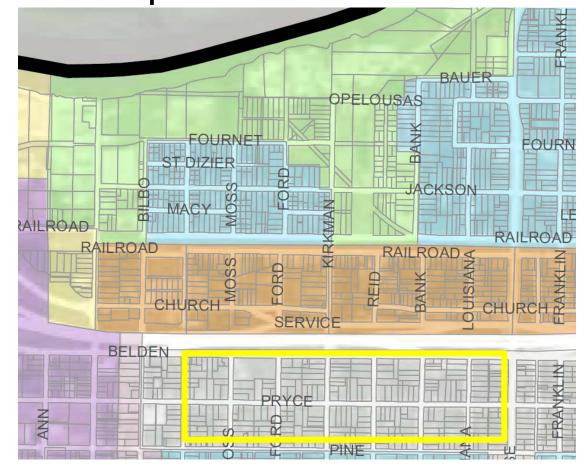


District B





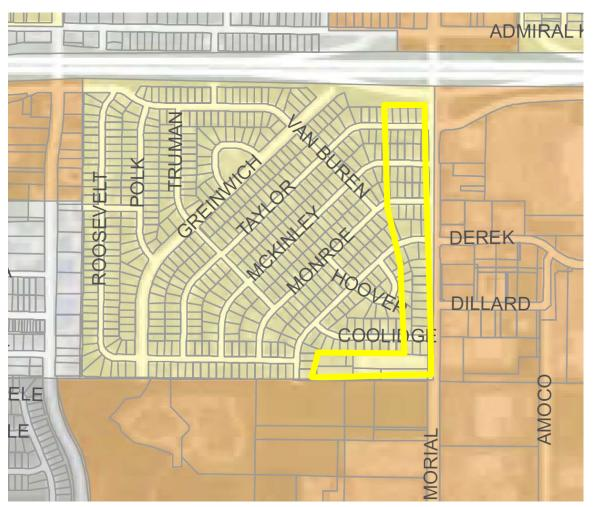
Current – Neighborhood



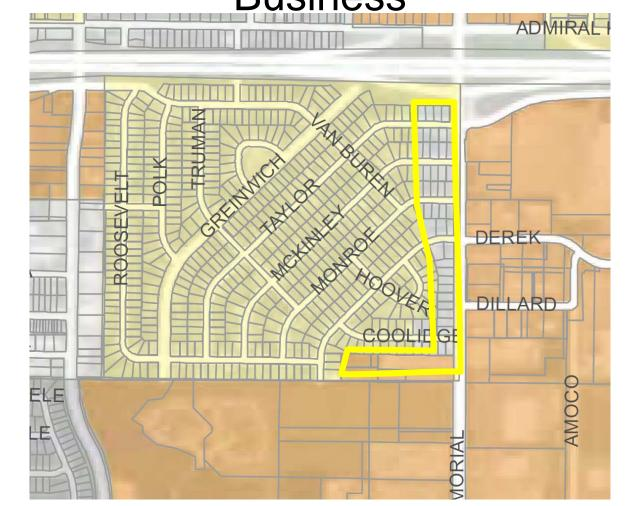
District C

Location of proposed zoning change

Current - Residential



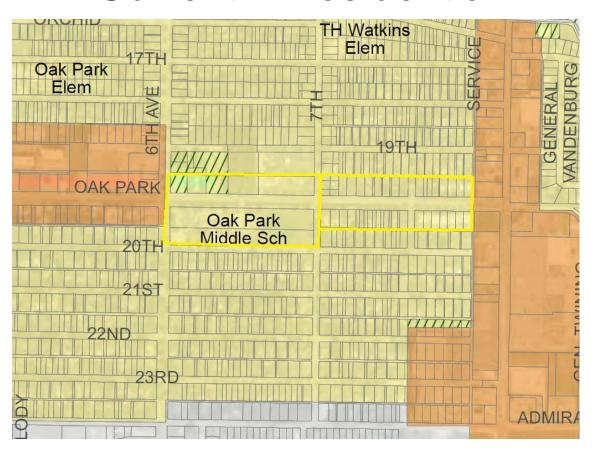
Proposed – Mixed Use and Business



District C



Current - Residential

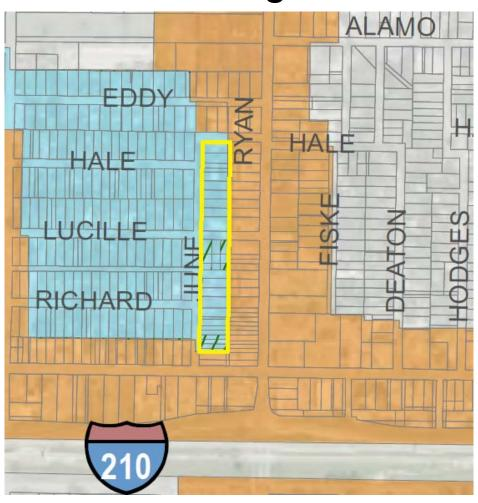


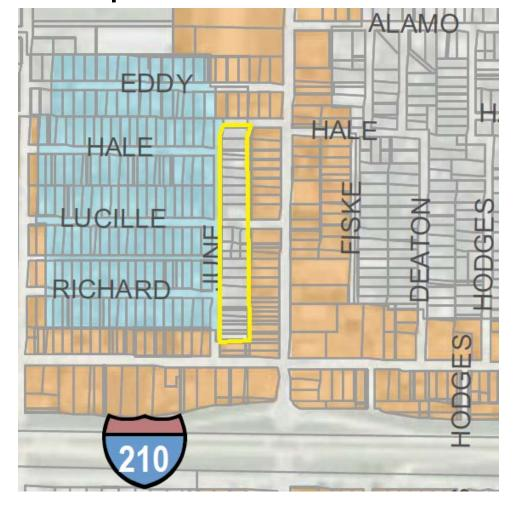
Proposed – Mixed Use & Neighborhood

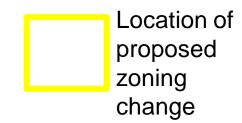




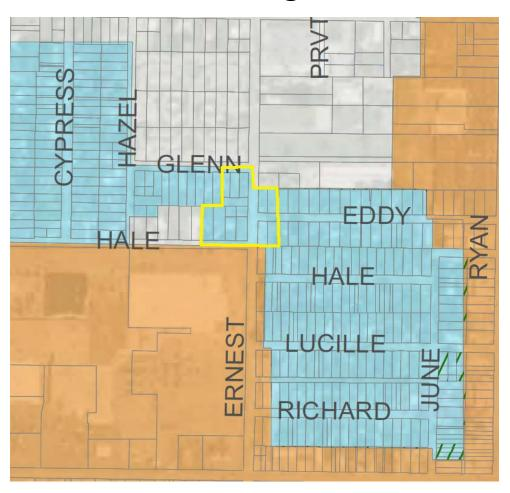
Current – Neighborhood

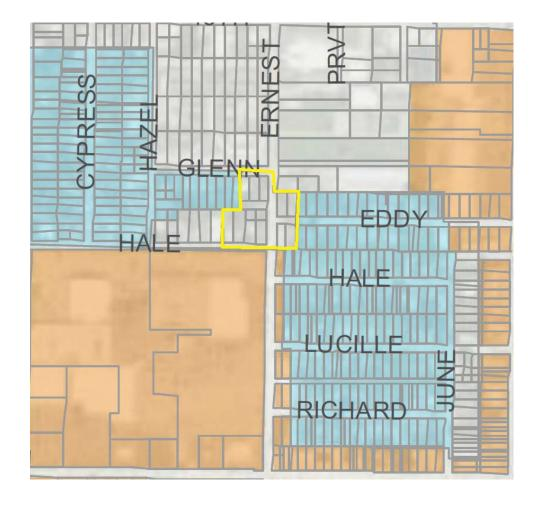






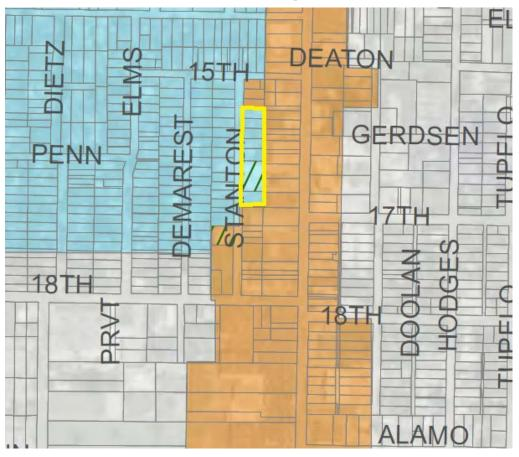
Current – Neighborhood

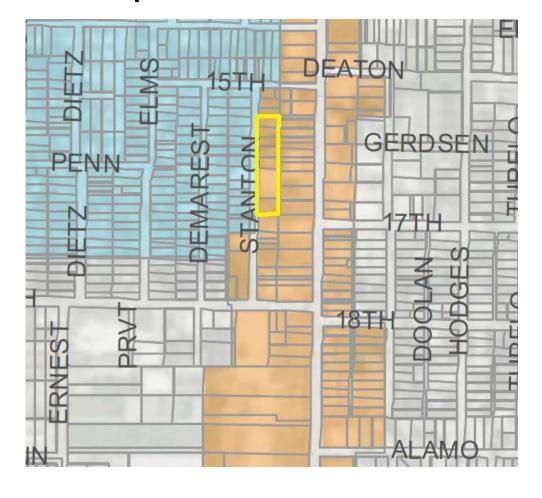






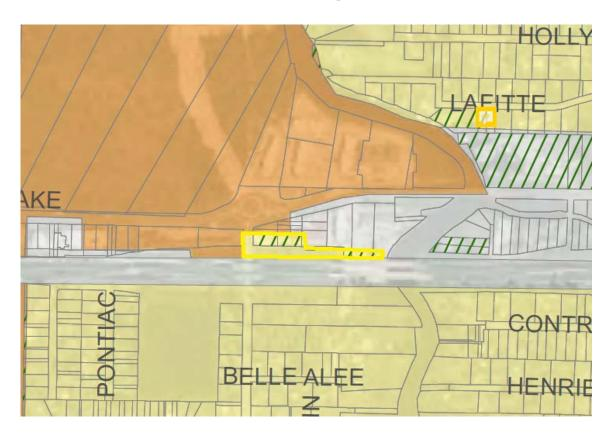
Current – Neighborhood

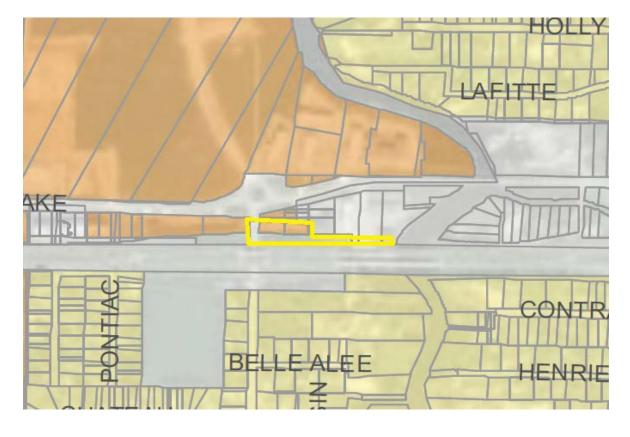




Location of proposed zoning change

Current – Neighborhood





Current - Residential



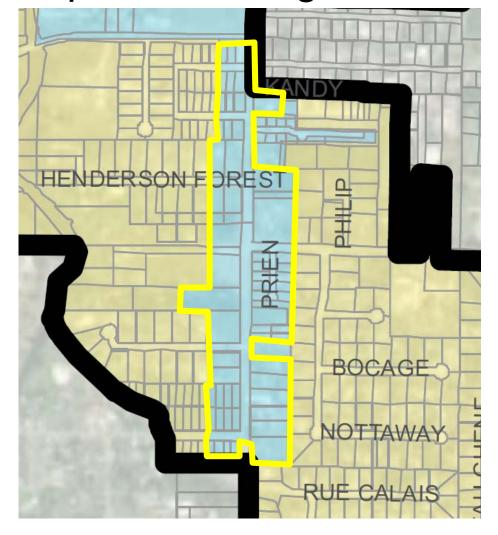




NOTTAWAY

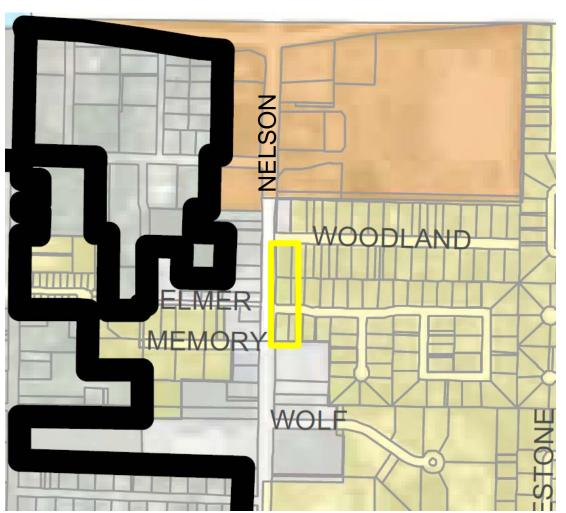
RUE CALAIS

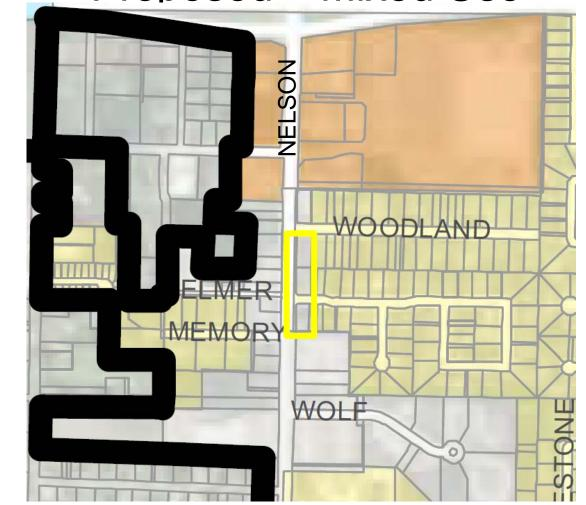
Proposed – Neighborhood



Location of proposed zoning change

Current - Residential

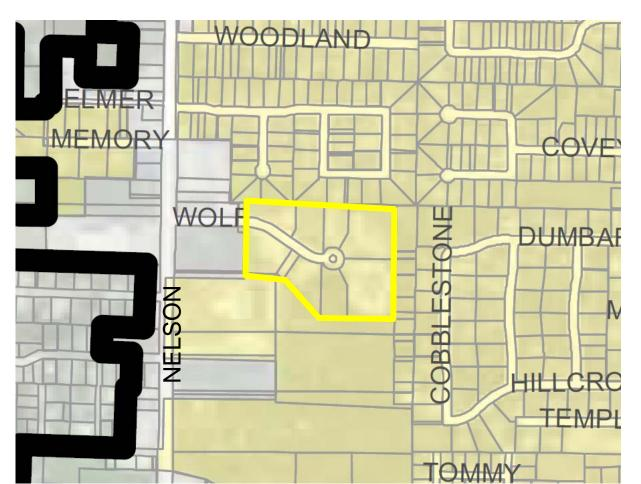


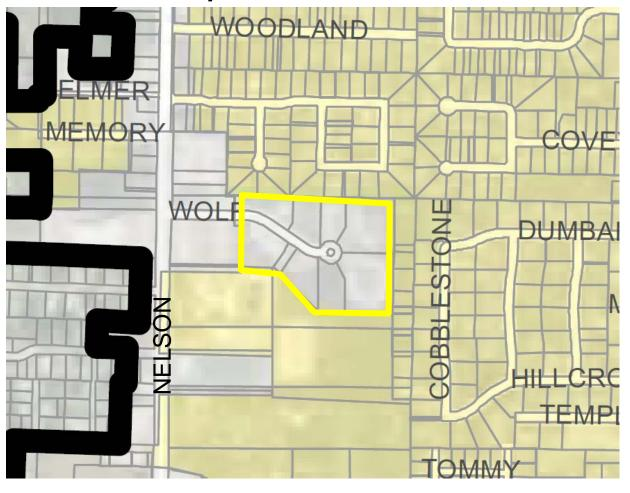


Location of proposed zoning

change

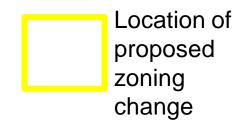
Current - Residential



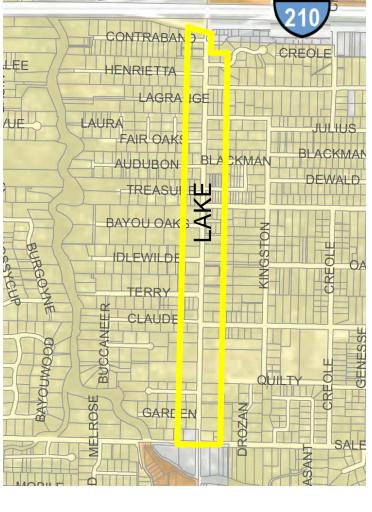


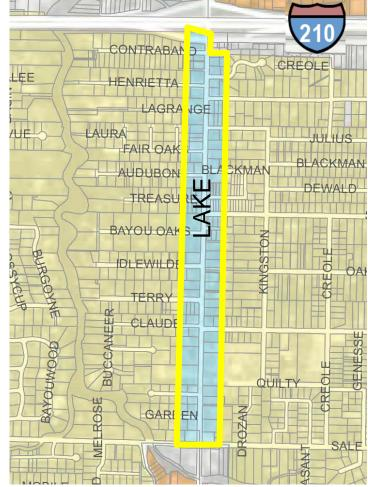
Current – Residential

District E



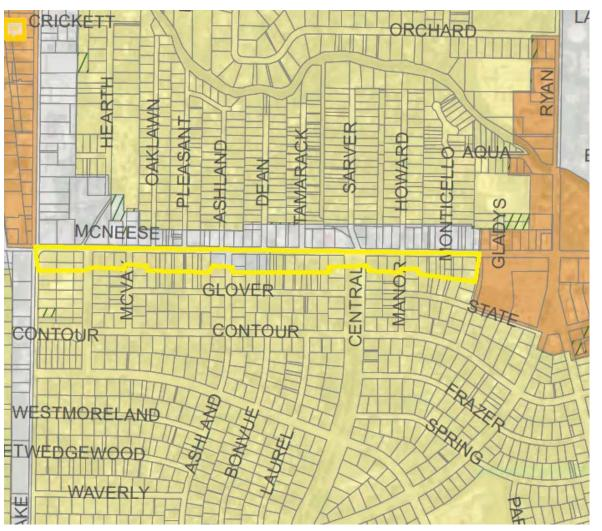
Proposed –
Neighborhood

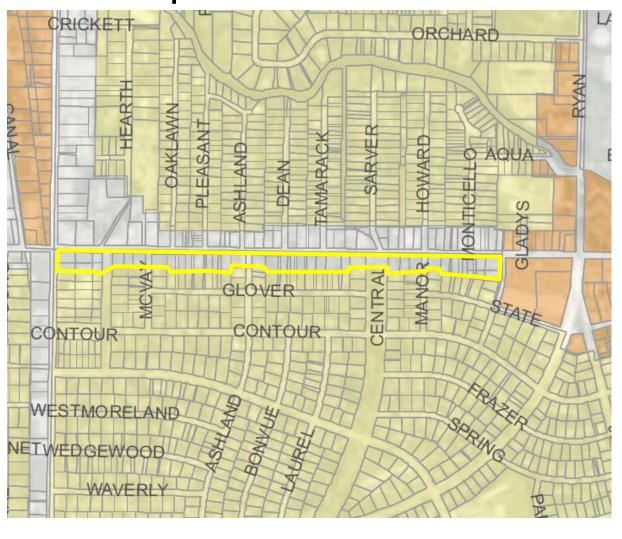




Location of proposed zoning change

Current - Residential



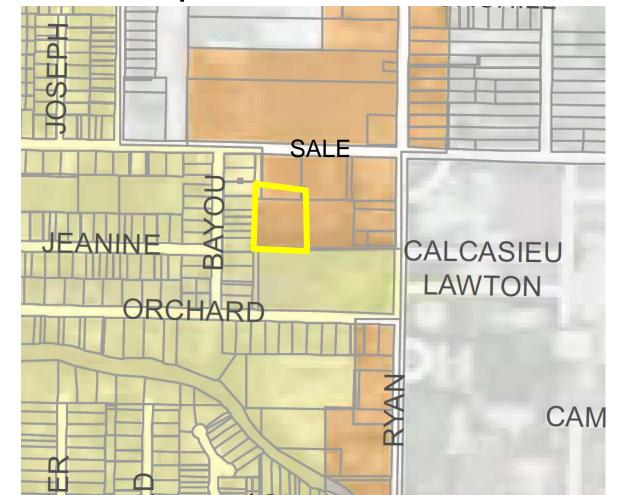


Location of proposed zoning change

Current - Residential

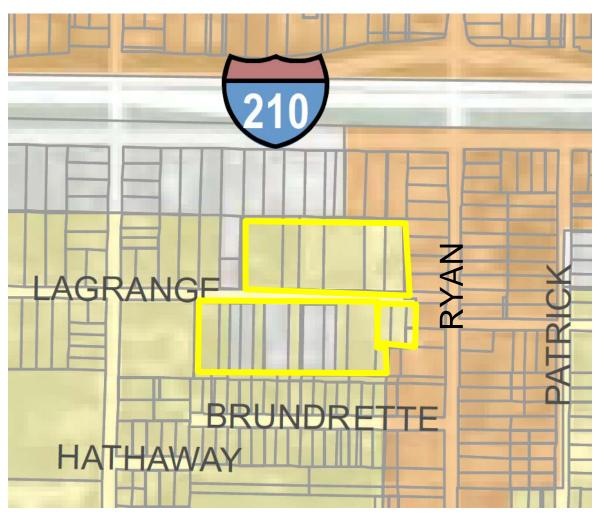


Proposed – Business

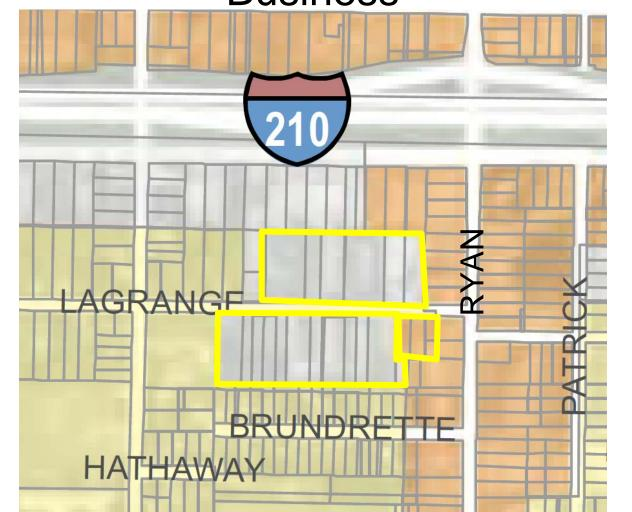




Current - Residential



Proposed – Mixed Use & Business

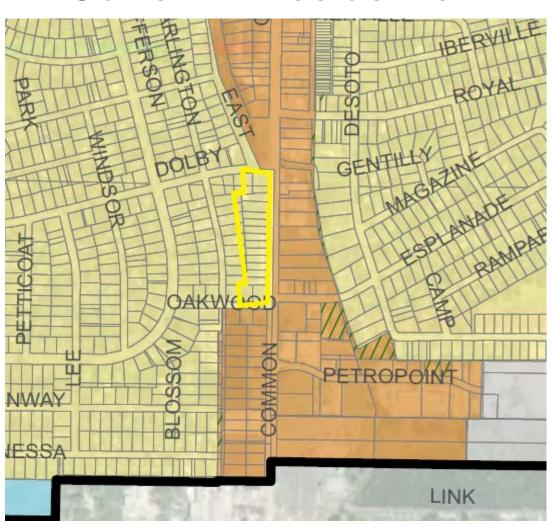


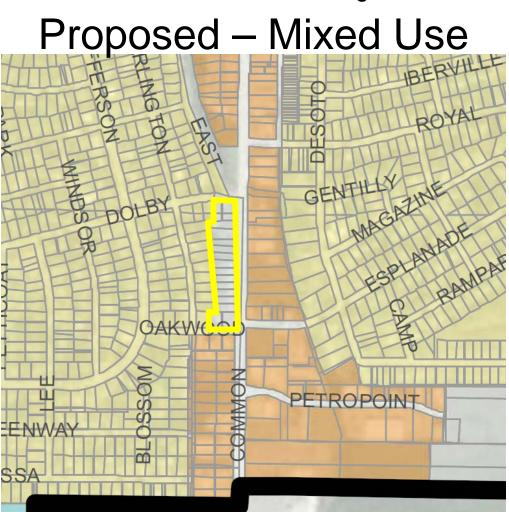
District F

Current – Residential





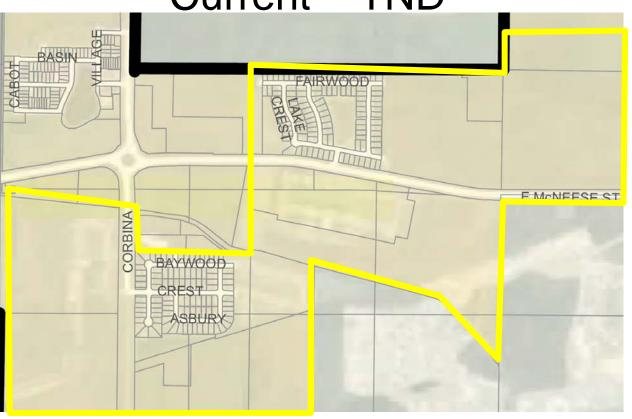




District F







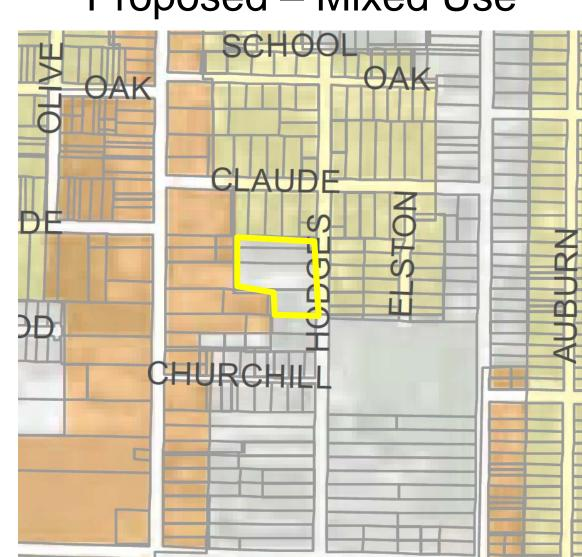
Proposed – Residential

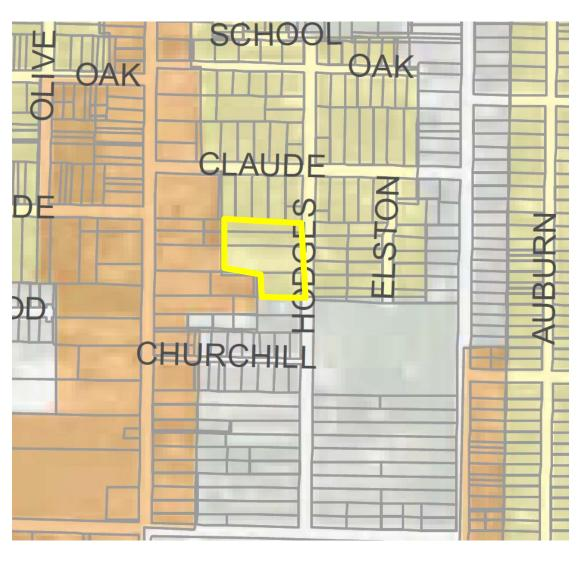


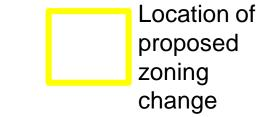
Current – Residential

District F

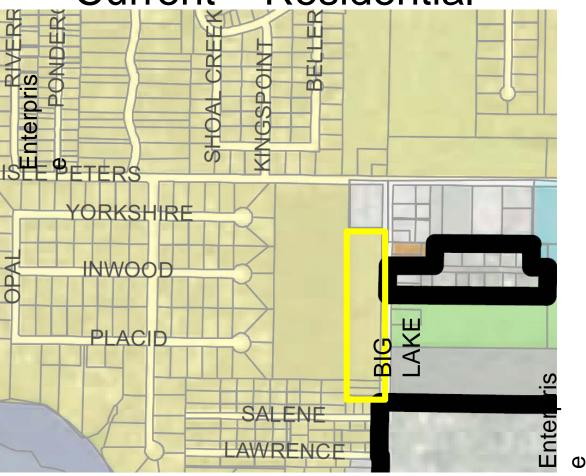








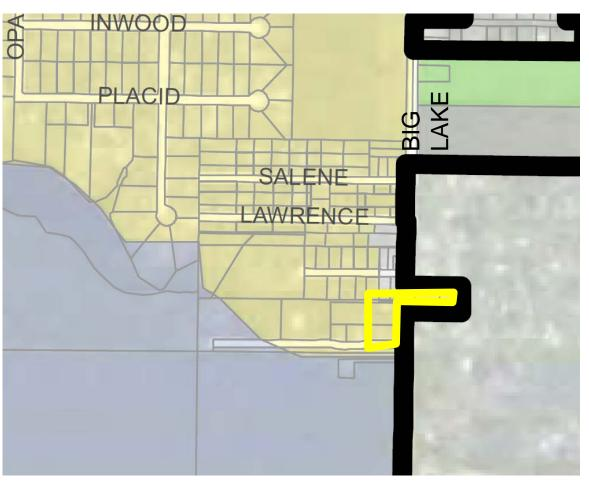
Current - Residential





Location of proposed zoning change

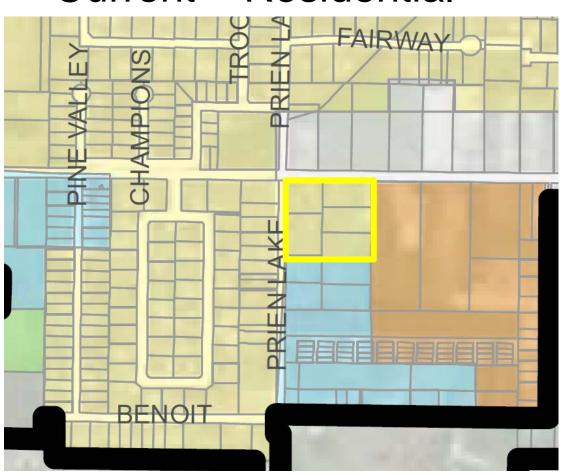
Current - Residential

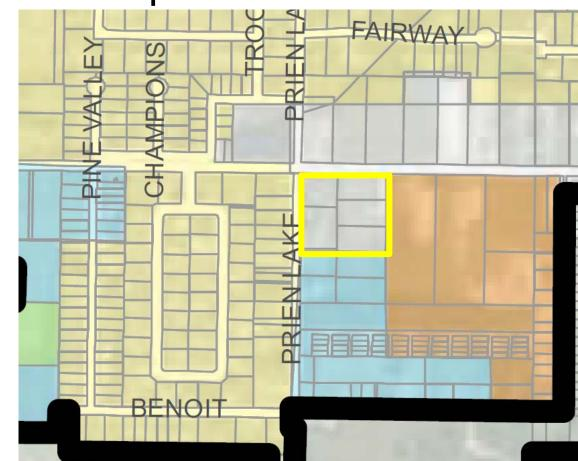




Location of proposed zoning change

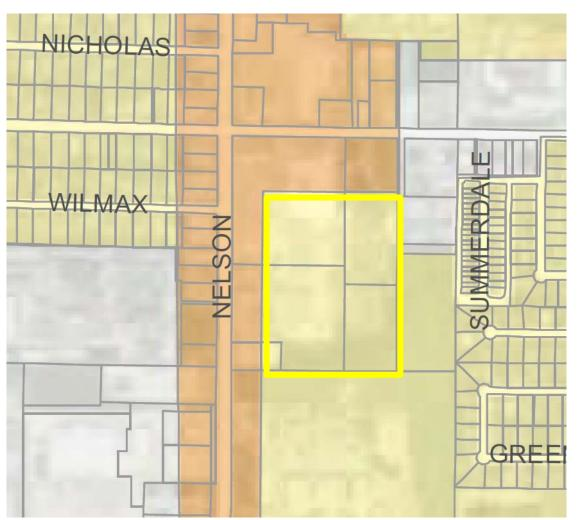
Current - Residential



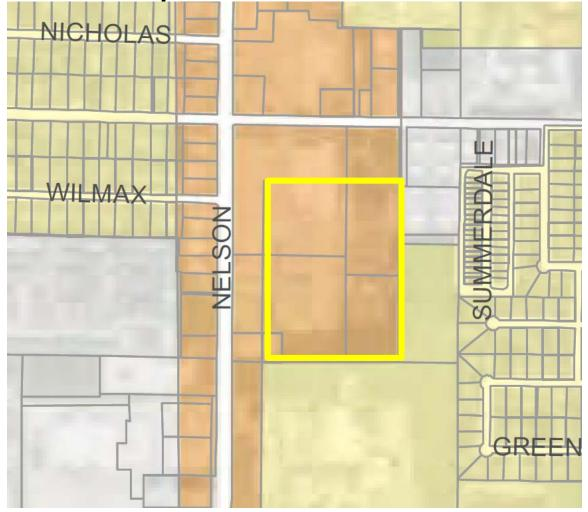


Location of proposed zoning change

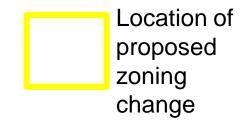
Current – Residential



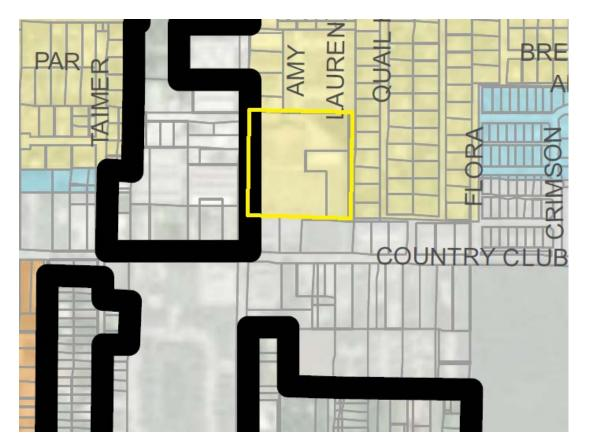
Proposed – Business



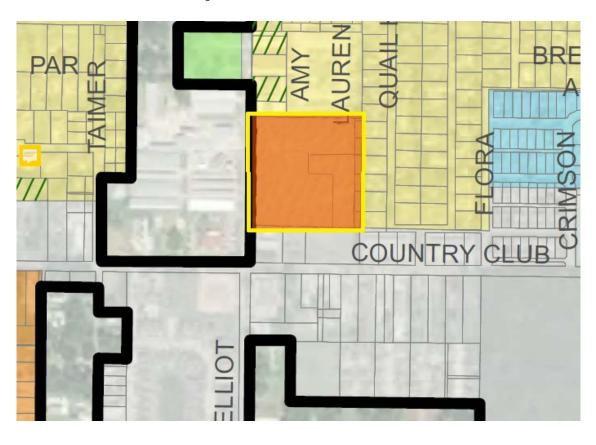
.: _ I



Current – Residential

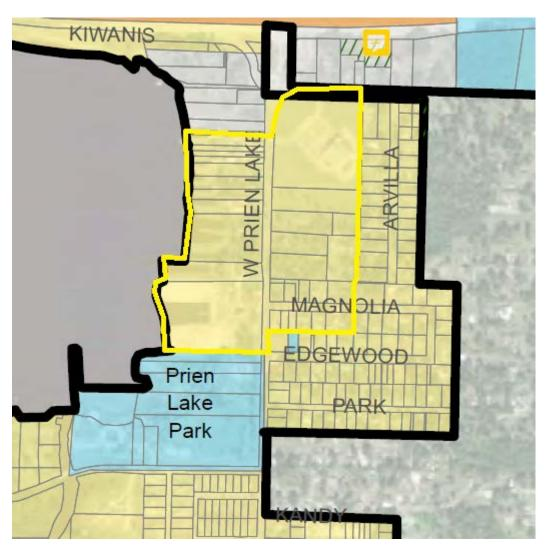


Proposed – Business

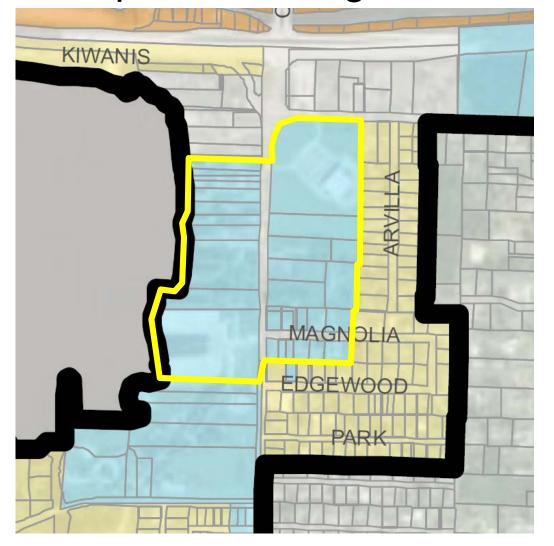


Location of proposed zoning change

Current – Residential



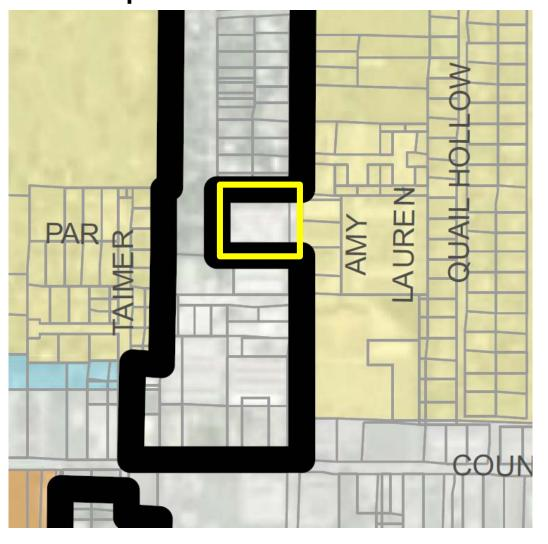
Proposed – Neighborhood



Location of proposed zoning change

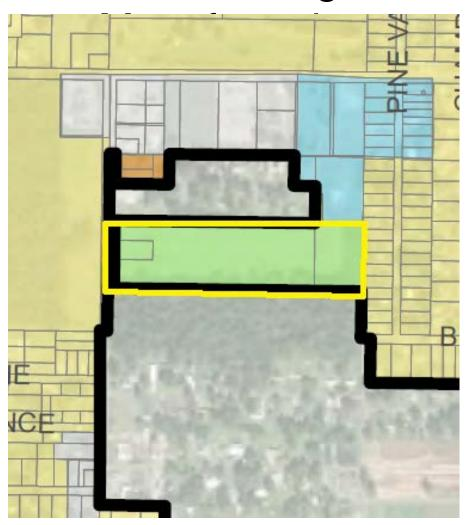
Current – Light

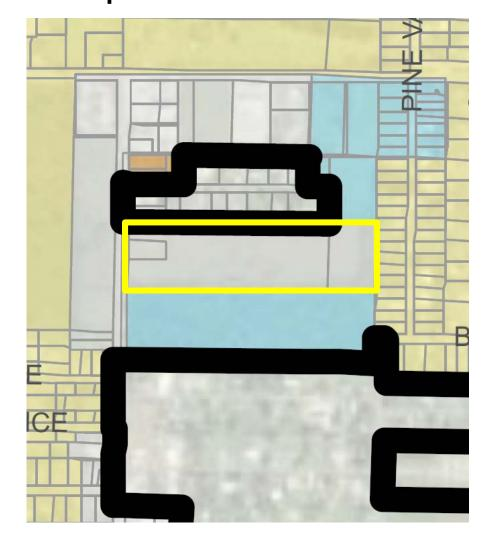




Location of proposed zoning change

Current – Light



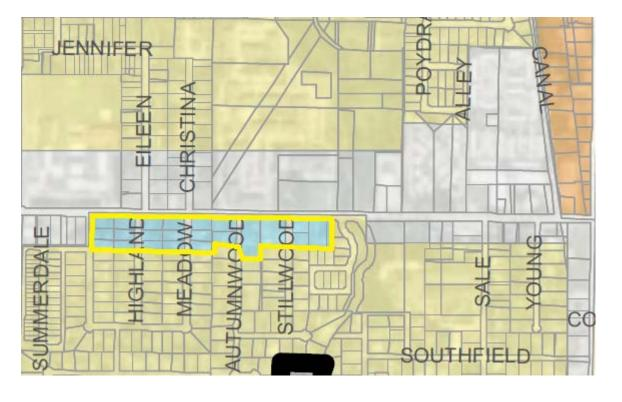




Current - Residential



Proposed – Neighborhood

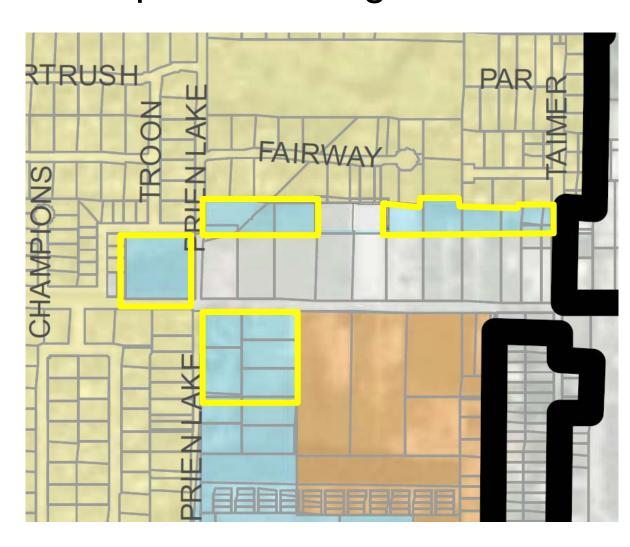


Location of proposed zoning change

Current – Residential



Proposed – Neighborhood



Current Path Forward

- Planning Commission to Consider Action on Recommended Zoning Changes – Monday, December 11, 2023
- Zoning Map Changes
 - Three Citywide Community Meetings (December 4, 5 & 7)
 - City Council to Consider Action on the Zoning Map Changes at one time –
 Wednesday, January 3, 2024

For questions or more information, contact the City of Lake Charles Planning Department by calling (337) 491-1542.